Lucan to
City Centre Core
Bus Corridor Scheme

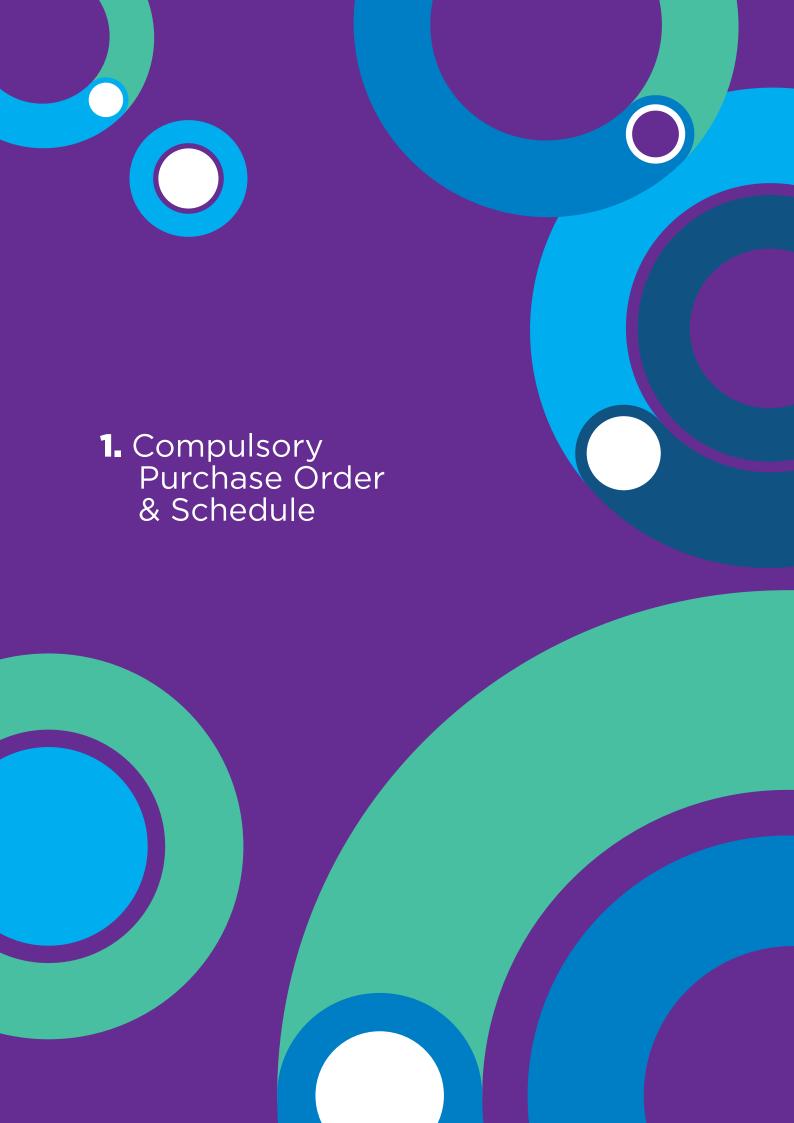
Compulsory Purchase Order

BUS CONNECTS

SUSTAINABLE TRANSPORT FOR A BETTER CITY.

CONTENTS

	COMPULSORY PURCHASE	
1.	ORDER & SCHEDULE	
	COMPULSORY PURCHASE ORDER	
	SCHEDULE PART I	Lands Being Permanently Acquired
	SCHEDULE PART II	Lands Being Temporarily Acquired
	SCHEDULE PART III (SECTION A)	Description of public rights of way to be extinguished
	SCHEDULE PART III (SECTION B)	Description of public rights of way to be restricted or otherwise interfered with
	SCHEDULE PART IV (SECTION A)	Description of private rights to be acquired
	SCHEDULE PART IV (SECTION B)	Description of private rights to be restricted or otherwise interfered with
	SCHEDULE PART IV (SECTION C)	Description of private rights to be temporarily restricted or otherwise interfered with
2.	OFFICIAL SEAL	







Lucan to City Centre Core Bus Corridor Scheme Compulsory Purchase Order 2022

National Transport Authority
Dún Scéine
Harcourt Lane
Dublin 2
D02 WT20

Tel: 01-879 8300 Fax: 01-879 8333



National Transport Authority Údarás Náisúnta Iompair www.nationaltransport.ie

Compulsory Acquisition of Land Lucan to City Centre Core Bus Corridor Scheme Compulsory Purchase Order 2022

FORM OF COMPULSORY PURCHASE ORDER UNDER SECTION 76 OF AND THE THIRD SCHEDULE TO THE HOUSING ACT 1966 AS EXTENDED BY SECTION 10 OF THE LOCAL GOVERNMENT (NO. 2) ACT 1960 AND AMENDED BY THE PLANNING AND DEVELOPMENT ACT 2000 (AS AMENDED)

LOCAL GOVERNMENT (NO. 2) ACT, 1960 AND SECTION 213 OF THE PLANNING AND DEVELOPMENT ACT, 2000 (AS AMENDED), SECTION 184 OF THE LOCAL GOVERNMENT ACT 2001 AND SECTION 44 OF THE DUBLIN TRANSPORT AUTHORITY ACT 2008 (AS AMENDED).

WHEREAS in pursuance of Section 10 of the Local Government (No. 2) Act, 1960 as substituted by Section 86 of the Housing Act, 1966 as amended by Section 6 and the Second Schedule of the Roads Act, 1993, and Section 76 of the Housing Act 1966 and the Third Schedule thereto, and the Planning and Development Act, 2000 (as amended) and under Section 213 of the Planning and Development Act, 2000 (as amended), and Section 184 of the Local Government Act 2001 and Section 44 of the Dublin Transport Authority Act 2008 (as amended), the National Transport Authority (hereinafter referred to as the "NTA") have decided to effect the acquisition of the land to which this Order relates under the Housing Act, 1966 (as amended) and under the Planning and Development Act 2000 (as amended):

NOW THEREFORE it is hereby ordered that:

- 1. Subject to the provisions of this Order, the NTA are hereby authorised:
 - a. to acquire compulsorily for the purpose of the construction of the Lucan to City
 Centre Core Bus Corridor Scheme which has an overall length of approximately
 9.7km, and commences at Junction 3 of the N4 Lucan Road / Lucan Bypass and
 is directed east towards the City Centre. From the R136 Ballyowen junction with

the R835 Lucan Road the route runs east along the R835 Lucan Road to the roundabout serving the Lucan Retail Park and also the N4 Lucan Road eastbound on-slip. It is then routed via the N4 (passing the Liffey Valley Shopping Centre) as far as Junction 7 (M50) and via the R148 along Palmerstown bypass, Chapelizod bypass, Con Colbert Road, St John's Road West, ending at Frank Sherwin Bridge, where it will join the prevailing traffic management regime on the South Quays, all in the County of Dublin and within the Dublin City Council (DCC) and South Dublin County Council (SDCC) administrative areas, for the purposes of facilitating public transport, and together with all ancillary and consequential works associated therewith, the lands described in Part I and Part II of the Schedule hereto which land is shown grey on the maps, Drawing Nos. 0006-DM-0001, 0006-DM-0002, 0006-DM-0003, 0006-DM-0004, 0006-DM-0005, 0006-DM-0006, 0006-DM-0007, 0006-DM-0008, 0006-DM-0009, 0006-DM-0010, 0006-DM-0011, 0006-DM-0012 and 0006-DM-0013, and marked "Lucan to City Centre Core Bus Corridor Scheme, Compulsory Purchase Order 2022", and sealed with the seal of the NTA and deposited at the offices of the NTA (hereinafter referred to as "the deposited maps"),

- b. to extinguish the public rights of way described in Part III (Section A) of the Schedule hereto by order made after the acquisition of the land, where the said public rights of way are over the land so acquired or any part thereof, or over land adjacent to or associated with the land so acquired or any part thereof,
- c. to restrict or otherwise interfere with the public rights of way described in Part III (Section B) of the Schedule hereto,
- d. to acquire the private rights described in Part IV (Section A) of the Schedule hereto.
- e. to restrict or otherwise interfere with the private rights described in Part IV (Section B) of the Schedule hereto,
- f. to temporarily restrict or otherwise interfere with the private rights described in Part IV (Section C) of the Schedule hereto.
- 2. The land described in Part I of the Schedule hereto and coloured grey on the said deposited maps is land being permanently acquired other than land consisting of a house or houses unfit for human habitation and not capable of being rendered fit for human habitation at reasonable expense.
- 3. The land described in Part II of the Schedule hereto and coloured grey on the said deposited maps is land being temporarily acquired other than land consisting of a house or houses unfit for human habitation and not capable of being rendered fit for human habitation at reasonable expense.
- 4. Subject to any necessary adaptation, the provisions of:
 - a. the Land Clauses Acts, (except Sections 127 to 132 of the Land Clauses Consolidation Act, 1845, and Article 20 of the Second Schedule to the Housing of the Working Classes Act, 1890), and

b. the Acquisition of Land (Assessment of Compensation) Act, 1919, as amended by the Acquisition of Land (Reference Committee) Act, 1925, the Property Values (Arbitrations and Appeals) Act, 1960, and the Local Government (Planning and Development) Acts, 1963 as applied by Section 265(3) of the Planning and Development Act, 2000 and as amended by Section 48 of the Planning and Development (Strategic Infrastructure) Act 2006.

as modified by the Third Schedule to the Housing Act, 1966, are hereby incorporated in this Order and the provisions of those Acts shall apply accordingly.

5. The Order may be cited as the:

"Lucan to City Centre Core Bus Corridor Scheme, Compulsory Purchase Order 2022"

SCHEDULE

Part I

Lands Being Permanently Acquired

Land other than land consisting of a house or houses unfit for human habitation and not capable of being rendered fit for human habitation at reasonable expense.

Part II

Lands Being Temporarily Acquired

Land other than land consisting of a house or houses unfit for human habitation and not capable of being rendered fit for human habitation at reasonable expense.

Part III (Section A)

Description of public rights of way to be extinguished.

Part III (Section B)

Description of public rights of way to be restricted or otherwise interfered with.

Part IV (Section A)

Description of private rights to be acquired.

Part IV (Section B)

Description of private rights to be restricted or otherwise interfered with.

Part IV (Section C)

Description of private rights to be temporarily restricted or otherwise interfered with.



Lands Being Permanently Acquired

Lands Being Permanently Acquired

Number on	Quantity,	, Description, and situation of land	Owners or Reputed Owners	Lessees or Reputed Lessees	Occupiers
map					
deposited at					
NTA					
1001(1).1i	Area (Ha):	0.05374	Health Service Executive,	None	Owner(s)
	Area (m2):	537.4	Dr. Steevens' Hospital,		
	Description:	Community	Dublin 8		
	County:	Dublin			
	Address:	Green space to the front of Dr.			
		Steevens' Hospital, St. John's Road,			
		Dublin 8			
					Eircom Ltd.,
					Eir Network Management
					Centre,
					2022 Bianconi Avenue,
					Citywest Business Campus,
					Dublin 24,
					D24HX03
					Electricity Supply Board,
					Two Gateway,
					East Wall Road,
					Dublin 3,
					D03 A995

Lands Being Permanently Acquired

Number on	Quantity	, Description, and situation of land	Owners or Reputed Owners	Lessees or Reputed Lessees	Occupiers
map					
deposited at					
NTA					
1004(1).1c	Area (Ha):	0.00605	Fox Connect Ltd.,	None	Electricity Supply Board,
	Area (m2):	60.5	1st Floor,		Two Gateway,
	Description:	Commercial	55 Percy Place,		East Wall Road,
	County:	Dublin	Dublin 4		Dublin 3,
	Address:	Fox Hunter Bar Car Park & Exit Road,			D03 A995
		Lucan, Co. Dublin			
					Elephant & Castle Limited,
					First Floor,
					55 Percy Place,
					Dublin 4
					The Foxhunter,
					Lucan Road,
					Ballydowd,
					Lucan,
					Co. Dublin,
					K78P285

Lands Being Permanently Acquired

Number on	Quantity	, Description, and situation of land	Owners or Reputed Owners	Lessees or Reputed Lessees	Occupiers
map					
deposited at					
NTA					
1004(1).1c	Area (Ha):	0.00605			Wowburger,
(cont'd)	Area (m2):	60.5			Lucan Road,
	Description:	Commercial			Ballydowd,
	County:	Dublin			Lucan,
	Address:	Fox Hunter Bar Car Park & Exit Road,			Co. Dublin,
		Lucan, Co. Dublin			K78P285
1005(1).1a	Area (Ha):	0.39505	Luttrellstown Castle Unlimited	None	Owner(s)
	Area (m2):	3950.5	Company,		
	Description:	Access Road	Castleknock,		
	County:	Dublin	Dublin 15		
	Address:	Access road to Hermitage Golf Club,			
		Lucan, Co. Dublin			
			South Dublin County Council,		Alrewas Investments Ltd.,
			County Hall,		5 Mitchell's Court,
			Tallaght,		Kerry Pike,
			Dublin 24,		Cork,
			D24A3XC		T23 R2CX

Lands Being Permanently Acquired

Number on	Quantity	, Description, and situation of land	Owners or Reputed Owners	Lessees or Reputed Lessees	Occupiers
map deposited at NTA					
1005(1).1a	Area (Ha):	0.39505			Mr. Matthew Fagan,
(cont'd)	Area (m2):	3950.5			c/o The Hermitage Golf
	Description:	Access Road			Club,
	County:	Dublin			Lucan,
	Address:	Access road to Hermitage Golf Club,			Co. Dublin,
		Lucan, Co. Dublin			K78R2P5
					Mr. Neville Murdock,
					c/o The Hermitage Golf
					Club,
					Lucan,
					Co. Dublin,
					K78R2P5
					Ms. June O'Brien,
					c/o The Hermitage Golf
					Club,
					Lucan,
					Co. Dublin,
					K78R2P5

Lands Being Permanently Acquired

Number on	Quantity	, Description, and situation of land	Owners or Reputed Owners	Lessees or Reputed Lessees	Occupiers
map deposited at NTA					
1005(1).1a (cont'd)	Area (Ha): Area (m2): Description: County: Address:	0.39505 3950.5 Access Road Dublin Access road to Hermitage Golf Club, Lucan, Co. Dublin			The Trustees of Hermitage Golf Club, c/o The Hermitage Golf Club, Lucan Road, Lucan, Co. Dublin, K78R2P5
1006(1).1f	Area (Ha): Area (m2): Description: County: Address:	0.01032 103.2 Recreational Dublin Entrance to Hermitage Golf Club, Lucan, Co. Dublin	Mr. Matthew Fagan, c/o The Hermitage Golf Club, Lucan, Co. Dublin, K78R2P5 Mr. Neville Murdock, c/o The Hermitage Golf Club, Lucan, Co. Dublin, K78R2P5	None	Owner(s) Alrewas Investments Ltd., 5 Mitchell's Court, Kerry Pike, Cork, T23 R2CX

Lands Being Permanently Acquired

Number on	Quantity	, Description, and situation of land	Owners or Reputed Owners	Lessees or Reputed Lessees	Occupiers
map deposited at NTA					
1006(1).1f	Area (Ha):	0.01032	Ms. June O'Brien,		
(cont'd)	Area (m2):	103.2	c/o The Hermitage Golf Club,		
	Description:	Recreational	Lucan,		
	County:	Dublin	Co. Dublin,		
	Address:	Entrance to Hermitage Golf Club,	K78R2P5		
		Lucan, Co. Dublin			
			South Dublin County Council,		
			County Hall,		
			Tallaght,		
			Dublin 24,		
			D24A3XC		
			The Trustees of Hermitage Golf		
			Club,		
			c/o The Hermitage Golf Club,		
			Lucan Road,		
			Lucan,		
			Co. Dublin,		
			K78R2P5		

Lands Being Permanently Acquired

Number on	Quantity	, Description, and situation of land	Owners or Reputed Owners	Lessees or Reputed Lessees	Occupiers
map					
deposited at					
NTA					
1007(1).1f	Area (Ha):	0.16720	Mr. Matthew Fagan,	None	Owner(s)
	Area (m2):	1672.0	c/o The Hermitage Golf Club,		
	Description:	Recreational	Lucan,		
	County:	Dublin	Co. Dublin,		
	Address:	Hermitage Golf Club, Lucan, Co.	K78R2P5		
		Dublin, K78R2P5			
			Mr. Neville Murdock,		
			c/o The Hermitage Golf Club,		
			Lucan,		
			Co. Dublin,		
			K78R2P5		
			K/6K2I 3		
			Ms. June O'Brien,		
			c/o The Hermitage Golf Club,		
			Lucan,		
			Co. Dublin,		
1			K78R2P5		

Lands Being Permanently Acquired

Number on	Quantity	, Description, and situation of land	Owners or Reputed Owners	Lessees or Reputed Lessees	Occupiers
map deposited at NTA					
1007(1).1f (cont'd)	Area (Ha): Area (m2): Description: County: Address:	0.16720 1672.0 Recreational Dublin Hermitage Golf Club, Lucan, Co. Dublin, K78R2P5	South Dublin County Council, County Hall, Tallaght, Dublin 24, D24A3XC The Trustees of Hermitage Golf Club, c/o The Hermitage Golf Club, Lucan Road, Lucan, Co. Dublin, K78R2P5		
1008(1).1f	Area (Ha): Area (m2): Description: County: Address:	0.03057 305.7 Recreational Dublin Hermitage Park, Lucan, Co. Dublin	Lark Developments Limited (Dissolved Company), c/o Minister for Public Expenditure and Reform, c/o Nelius Lynch/ Philip Byrne, Office of Public Works, Jonathan Swift Street, Trim, Co. Meath, C15 NX36	None	Owner(s)

Lands Being Permanently Acquired

Number on		, Description, and situation of land	Owners or Reputed Owners	Lessees or Reputed Lessees	Occupiers
map		_			_
deposited at					
NTA					
1008(1).1f	Area (Ha):	0.03057	South Dublin County Council,		
(cont'd)	Area (m2):	305.7	County Hall,		
	Description:	Recreational	Tallaght,		
	County:	Dublin	Dublin 24,		
	Address:	Hermitage Park, Lucan, Co. Dublin	D24A3XC		
1009(1).1c	Area (Ha):	0.01025	South Dublin County Council,	None	Owner(s)
	Area (m2):	102.5	County Hall,		
	Description:	Commercial	Tallaght,		
	County:	Dublin	Dublin 24,		
	Address:	Sureweld, Fonthill, Lucan, Co. Dublin, K78 EH50	D24A3XC		
			Sureweld International Limited,		Cellnex Ireland Limited,
			Lucan Road,		Suite 311,
			Lucan,		Q House,
			Co. Dublin,		76 Furze Road,
			K78EH50		Sandyford Business Park,
					Dublin 18,
					D18YV50

Lands Being Permanently Acquired

Number on		, Description, and situation of land	Owners or Reputed Owners	Lessees or Reputed Lessees	Occupiers
map			_		_
deposited at					
NTA					
1009(1).1c	Area (Ha):	0.01025			On Tower Ireland Limited,
(cont'd)	Area (m2):	102.5			Suite 311 Q House,
	Description:	Commercial			76 Furze Road,
	County:	Dublin			Sandyford Industrial Estate,
	Address:	Sureweld, Fonthill, Lucan, Co. Dublin,			Dublin 18,
		K78 EH50			D18 YV50
					Three Ireland (Hutchison)
					Limited,
					28/29 Sir John Rogerson's
					Quay,
					Dublin 2,
					D02EY80
1010(1).1i	Area (Ha):	0.17697	Hermitage Clinic Unlimited	None	Owner(s)
	Area (m2):	1769.7	Company,		
	Description:	Community	Old Lucan Road,		
	County:	Dublin	Dublin 20,		
	Address:	Woodland to Front of Hermitage	D20W722		
		Clinic, Lucan, Co. Dublin			

Lands Being Permanently Acquired

Number on	Quantity	, Description, and situation of land	Owners or Reputed Owners	Lessees or Reputed Lessees	Occupiers
map					
deposited at NTA					
1010(1).1i	Area (Ha):	0.17697	South Dublin County Council,		Ervia,
(cont'd)	Area (m2):	1769.7	County Hall,		Colvill House,
	Description:	Community	Tallaght,		24-26 Talbot Street,
	County:	Dublin	Dublin 24,		Dublin 1,
	Address:	Woodland to Front of Hermitage	D24A3XC		D01NP86
		Clinic, Lucan, Co. Dublin			
			Torcross Unlimited Company,		
			Old Lucan Road,		
			Dublin 20,		
			D20W722		
1011(1).1b	Area (Ha):	0.02096	Luttrellstown Castle Unlimited	None	The Governors of St.
,	Area (m2):	209.6	Company,		Patrick's Hospital,
	Description:	Agriculture	Castleknock,		St. Edmundsbury,
	County:	Dublin	Dublin 15		Lucan,
	Address:	Land opposite Lucan Retail Park,			Co. Dublin,
		Lucan Road, Lucan, Co. Dublin			K78NW63

Lands Being Permanently Acquired

Number on	Quantity, Description, and situation of land		Owners or Reputed Owners	Lessees or Reputed Lessees	Occupiers
map deposited at NTA					
1012(1).1f	Area (Ha): Area (m2): Description: County: Address:	0.16970 1697.0 Recreational Dublin Land opposite junction of Lucan Road & Ballyowen Road, Lucan, Co. Dublin	Luttrellstown Castle Unlimited Company, Castleknock, Dublin 15 South Dublin County Council, County Hall, Tallaght, Dublin 24, D24A3XC	None	Owner(s) Health Service Executive, Dr. Steevens' Hospital, Dublin 8
					The Governors of St. Patrick's Hospital, St. Edmundsbury, Lucan, Co. Dublin, K78NW63

Lands Being Permanently Acquired

Number on	Quantity	, Description, and situation of land	Owners or Reputed Owners	Lessees or Reputed Lessees	Occupiers
map deposited at NTA					
1013(1).1f	Area (Ha): Area (m2): Description: County: Address:	0.11297 1129.7 Recreational Dublin Green area adjacent to Hermitage Medical Centre Entrance, Fonthill, Co. Dublin	Barkhill Ltd., 21 Lavitt's Quay, Co. Cork, T12HYT9 Marese Limited, One Royal Canal House, Royal Canal Park, Dublin 15 South Dublin County Council, County Hall, Tallaght, Dublin 24, D24A3XC	None	Owner(s) Ervia, Colvill House, 24-26 Talbot Street, Dublin 1, D01NP86

Lands Being Permanently Acquired

Number on	Quantity	, Description, and situation of land	Owners or Reputed Owners	Lessees or Reputed Lessees	Occupiers
map					
deposited at NTA					
1013(1).1f	Area (Ha):	0.11297	Torcross Unlimited Company,		
(cont'd)	Area (m2):	1129.7	Old Lucan Road,		
	Description:	Recreational	Dublin 20,		
	County:	Dublin	D20W722		
	Address:	Green area adjacent to Hermitage			
		Medical Centre Entrance, Fonthill, Co.			
		Dublin			
1014/1>1	A (77.)	0.12224	D 117111	A 'CC AV II OCC'	
1014(1).1c	Area (Ha):	0.13226	Barkhill Ltd.,	Liffey Valley Office	Owner(s)
	Area (m2):	1322.6	21 Lavitt's Quay,	Campus Management	
	Description:	Commercial	Co. Cork,	Company CLG,	
	County:	Dublin	Т12НҮТ9	21 Lavitt's Quay,	
	Address:	Land adjoining Block B, Liffey Valley		Cork,	
		Office Campus & Fonthill Road,		Co. Cork,	
		Quarryvale, Co. Dublin		T12HYT9	
			BVK Elektra 2 Liffey Phase 1		Abbott,
			ICAV,		Floor 3,
			25-28 North Wall Quay,		Block B,
			Dublin 1		Liffey Valley Office
					Campus,
					Dublin 22

Lands Being Permanently Acquired

Number on	Quantity	, Description, and situation of land	Owners or Reputed Owners	Lessees or Reputed Lessees	Occupiers
map deposited at NTA					
1014(1).1c	Area (Ha):	0.13226	Comhlucht na h-Eireann Um		Amo t/a Johnson &
(cont'd)	Area (m2):	1322.6	Arachas Cuideachta Phoibli		Johnson,
	Description:	Commercial	Theoranta (New Ireland		Floor 4,
	County:	Dublin	Assurance Co. PLC),		Block B,
	Address:	Land adjoining Block B, Liffey Valley	5-9 Frederick Street South,		Liffey Valley Office
		Office Campus & Fonthill Road,	Dublin 2,		Campus,
		Quarryvale, Co. Dublin	D02 DF29		Dublin 22
			Northern Trust Fiduciary Services (Ireland) Ltd, Northern Trust, Georges Court, 54-62 Townsend Street, Dublin 2, D02 R156		Barkhill Ltd., 21 Lavitt's Quay, Co. Cork, T12HYT9
					C. J. Fallon, Floor 1, Block B, Liffey Valley Office Campus, Dublin 22

Lands Being Permanently Acquired

Number on	Quantity	, Description, and situation of land	Owners or Reputed Owners	Lessees or Reputed Lessees	Occupiers
map					
deposited at					
NTA					
1014(1).1c	Area (Ha):	0.13226			South Dublin County
(cont'd)	Area (m2):	1322.6			Council,
	Description:	Commercial			County Hall,
	County:	Dublin			Tallaght,
	Address:	Land adjoining Block B, Liffey Valley			Dublin 24,
		Office Campus & Fonthill Road,			D24A3XC
		Quarryvale, Co. Dublin			
					The Occupier,
					Floor 1,
					Block B,
					Liffey Valley Office
					Campus,
					Dublin 22
					Valero,
					Floor 2,
					Block B,
					Liffey Valley Office
					Campus,
					Dublin 22

Lands Being Permanently Acquired

Number on	Quantity	, Description, and situation of land	Owners or Reputed Owners	Lessees or Reputed Lessees	Occupiers
map deposited at NTA					
1015(1).1c	Area (Ha): Area (m2): Description: County: Address:	0.00349 34.9 Commercial Dublin Palmerstown Lodge, 22 Kennelsfort Road Lower, Palmerstown, Dublin 20, D20 DC99	Mr. Gerald O'Connor, Palmerstown Lodge, 22 Kennelsfort Road Lower, Palmerstown, Dublin 20, D20DC99 South Dublin County Council, County Hall, Tallaght, Dublin 24, D24A3XC Swift Accommodation Limited, Palmerstown Lodge, 22 Kennelsfort Road Lower, Palmerstown, Dublin 20, D20DC99	Owner(s)	Owner(s)

Lands Being Permanently Acquired

Number on	Quantity	, Description, and situation of land	Owners or Reputed Owners	Lessees or Reputed Lessees	Occupiers
map deposited at NTA					
1016(1).1c	Area (Ha): Area (m2): Description: County: Address:	0.00363 36.3 Commercial Dublin 20 Kennelsfort Road Lower, Palmerstown, Dublin 20, D20 CX86	Mr. John Desmond Bruton, Confey Stud, Leixlip, Co. Kildare, W23H5CD Ms. Christina Jane Bruton, 46 Cherbury Court, Booterstown, Blackrock, Co. Dublin, A94YK73 Ms. Mary Alford, Confey Stud, Leixlip, Co. Kildare, W23H5CD	Mr. Festus Haastrup, 20 Kennelsfort Road Lower, Dublin 20, D20CX86 Mr. Michael O'Sullivan, 20 Kennelsfort Road Lower, Palmerstown, Palmerstown, Dublin 20, D20CX86 Swift Accommodation Limited, Palmerstown Lodge, 22 Kennelsfort Road Lower, Palmerstown, Dublin 20, D20DC99	Eircom Ltd., Eir Network Management Centre, 2022 Bianconi Avenue, Citywest Business Campus, Dublin 24, D24HX03 Electricity Supply Board, Two Gateway, East Wall Road, Dublin 3, D03 A995

Lands Being Permanently Acquired

Number on	Quantity	, Description, and situation of land	Owners or Reputed Owners	Lessees or Reputed Lessees	Occupiers
map deposited at NTA					
1016(1).1c	Area (Ha):	0.00363	The Estate of Richard D.	The Estate of Patrick	
(cont'd)	Area (m2):	36.3	Bruton,	Molloy,	
	Description:	Commercial	c/o Marion Bruton,	c/o Padraig Molloy,	
	County:	Dublin	27 Park Drive,	Saint Philomena's,	
	Address:	20 Kennelsfort Road Lower,	Ranelagh,	Hazelhatch Road,	
		Palmerstown, Dublin 20, D20 CX86	Dublin 6,	Celbridge,	
			D06R1H7	Co. Kildare	
1017(1).1f	Area (Ha):	0.00707	South Dublin County Council,	None	Owner(s)
	Area (m2):	70.7	County Hall,		
	Description:	Recreational	Tallaght,		
	County:	Dublin	Dublin 24,		
	Address:	Green space at junction of Kennelsfort	D24A3XC		
		Road Upper & Palmerstown Bypass,			
		Palmerstown, Dublin 20			
1017(2).1f	Area (Ha):	0.01948	South Dublin County Council,	None	Owner(s)
	Area (m2):	194.8	County Hall,		
	Description:	Recreational	Tallaght,		
	County:	Dublin	Dublin 24,		
	Address:	Green space at junction of Kennelsfort	D24A3XC		
		Road Upper & Palmerstown Bypass,			
		Palmerstown, Dublin 20			

Lands Being Permanently Acquired

Number on map deposited at NTA	Quantity	, Description, and situation of land	Owners or Reputed Owners	Lessees or Reputed Lessees	Occupiers
1018(1).1f	Area (Ha): Area (m2): Description: County: Address:	0.39786 3978.6 Recreational Dublin Green area along Palmerstown Bypass, Palmerstown, Dublin 20	South Dublin County Council, County Hall, Tallaght, Dublin 24, D24A3XC The Estate of Emma White, deceased, c/o Barbara Statham, 15 Adelphi Quay, Waterford, X91KDC9 The Estate of Louis Kinlen, deceased, c/o Kevin Kinlen, 48 Waltham Terrace, Blackrock, Co. Dublin	None	Owner(s)

Lands Being Permanently Acquired

Number on	Quantity	, Description, and situation of land	Owners or Reputed Owners	Lessees or Reputed Lessees	Occupiers
map deposited at NTA		-	-		-
1019(1).1c	Area (Ha): Area (m2): Description: County: Address:	0.01534 153.4 Commercial Dublin Green space at Palmerstown Service Station, Lucan Road, Dublin 20, D20 K720	Mr. Barry Lyons, Barry Lyons Solicitors, Crescent Hall, Mount Street Crescent, Dublin 2, D02YF20	Circle K Ireland Energy Limited, c/o Jonathan Preston, Circle K House, Beech Hill Office Campus, Beech Hill Road, Dublin 4, D04Y016	Applegreen, 17 Joyce Way, Park West Business Park, Dublin 12, D12F2V3
			Mr. Graham Kenny, Kenny Solicitors, 57 Fitzwilliam Square, Dublin 2, D02CP02 South Dublin County Council, County Hall, Tallaght, Dublin 24, D24A3XC	Petrogas Group Ltd., 17 Joyce Way, Park West Business Park, Dublin12, D12F2V3	South Dublin County Council, County Hall, Tallaght, Dublin 24, D24A3XC

Lands Being Permanently Acquired

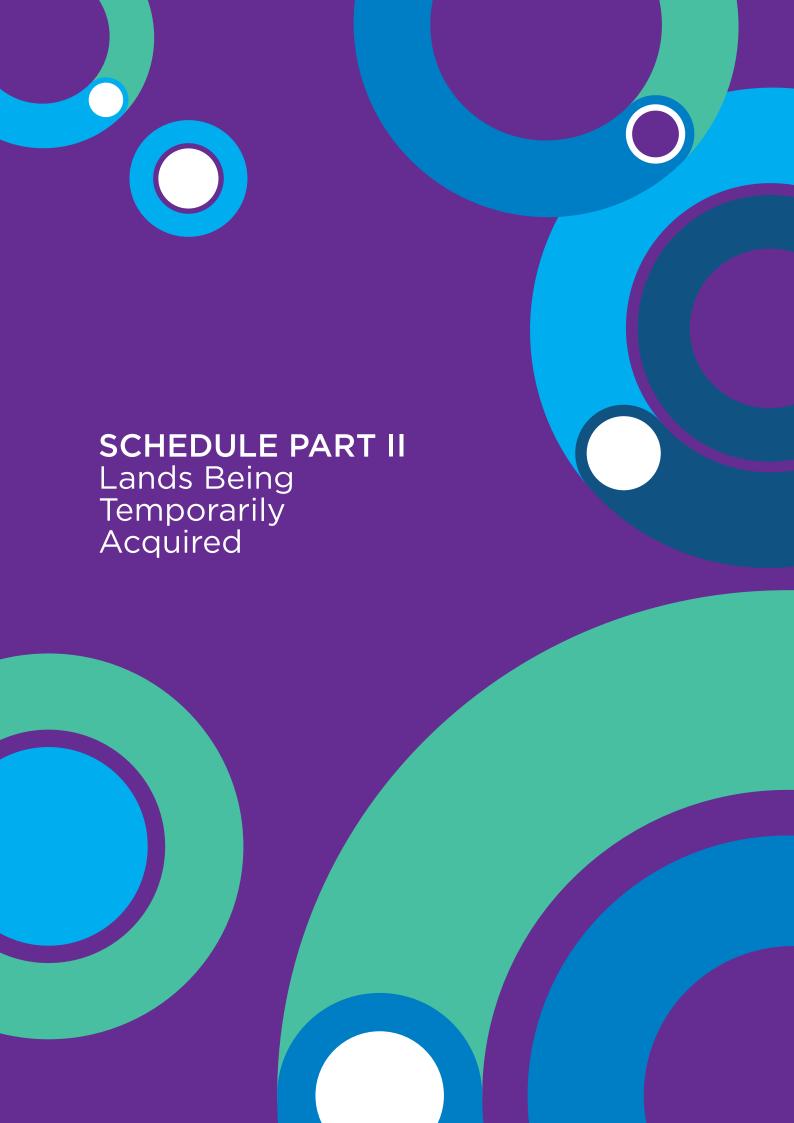
Number on map deposited at NTA	Quantity	, Description, and situation of land	Owners or Reputed Owners	Lessees or Reputed Lessees	Occupiers
1020(1).1f	Area (Ha): Area (m2): Description: County: Address:	0.00597 59.7 Recreational Dublin Green verge along Palmerstown Bypass, beside Palmerstown Avenue, Palmerstown, Dublin 20	Respond, Airmount, Dominick Place, Co. Waterford, X91D780	None	Owner(s)
			South Dublin County Council, County Hall, Tallaght, Dublin 24, D24A3XC		Eircom Ltd., Eir Network Management Centre, 2022 Bianconi Avenue, Citywest Business Campus, Dublin 24, D24HX03 Electricity Supply Board, Two Gateway, East Wall Road, Dublin 3, D03 A995

Lands Being Permanently Acquired

Number on		, Description, and situation of land	Owners or Reputed Owners	Lessees or Reputed Lessees	Occupiers
map deposited at NTA					
1021(1).1f	Area (Ha): Area (m2): Description: County: Address:	0.06688 668.8 Recreational Dublin Road embankment adjoining City of Dublin Education & Training Board, Chapelizod Bypass, Dublin 20	Dublin City Council, Civic Offices, Wood Quay, Dublin 8, D08 RF3F	None	Owner(s)
1022(1).1f	Area (Ha): Area (m2): Description: County: Address:	0.01904 190.4 Recreational Dublin Land at junction of Chapelizod Bypass & Chapelizod Hill Road, Chapelizod, Dublin 20	Dublin City Council, Civic Offices, Wood Quay, Dublin 8, D08 RF3F	None	Owner(s)
			Parkvale Developments Limited (Dissolved Company), c/o The Minister for Public Expenditure and Reform/Nelius Lynch/Philip Byrne, Office of Public Works, Jonathan Swift Street, Trim. Co. Meath. C15 NX36		

Lands Being Permanently Acquired

Number on	Quantity, Description, and situation of land		Owners or Reputed Owners	Lessees or Reputed Lessees	Occupiers
map					
deposited at					
NTA					
1023(1).1f	Area (Ha):	0.08563	Dublin City Council,	Owner(s)	Owner(s)
	Area (m2):	856.3	Civic Offices,		
	Description:	Recreational	Wood Quay,		
	County:	Dublin	Dublin 8,		
	Address:	Knockmaree Apartments, Chapelizod	D08 RF3F		
		Hill Road, Chapelizod Bypass, Dublin			
		8			
			Knockmaree Management		
			Company CLG,		
			6 Charlemont Terrace,		
			Crofton Road,		
			Dun Laoghaire,		
			Co. Dublin,		
			A96F8W5		



Lands Being Temporarily Acquired

Lands Being Temporarily Acquired

Number on	Quantity	, Description, and situation of land	Owners or Reputed Owners	Lessees or Reputed Lessees	Occupiers
map					
deposited at					
NTA					
1001(2).2i	Area (Ha):	0.05176	Health Service Executive,	None	Owner(s)
	Area (m2):	517.6	Dr. Steevens' Hospital,		
	Description:	Community	Dublin 8		
	County:	Dublin			
	Address:	Green space to the front of Dr.			
		Steevens' Hospital, St. John's Road,			
		Dublin 8			
					Eircom Ltd.,
					Eir Network Management
					Centre,
					2022 Bianconi Avenue,
					Citywest Business Campus,
					Dublin 24,
					D24HX03
					Electricites Consules Decard
					Electricity Supply Board,
					Two Gateway,
					East Wall Road,
					Dublin 3,
					D03 A995

Lands Being Temporarily Acquired

Number on		, Description, and situation of land	Owners or Reputed Owners	Lessees or Reputed Lessees	Occupiers
map deposited at NTA					
1002(1).2a	Area (Ha): Area (m2): Description: County: Address:	0.03580 358.0 Access Road Dublin St. John's Road West and part of LUAS stop and tracks at Heuston Station, Dublin 8	Dublin City Council, Civic Offices, Wood Quay, Dublin 8, D08 RF3F	None	Owner(s)
			National Roads Authority operating as Transport Infrastructure Ireland, Parkgate Business Centre, Parkgate Street, Northside, Dublin 8, D08DK10		
1003(1).2a	Area (Ha): Area (m2): Description: County: Address:	0.10348 1034.8 Access Road Dublin Roadway at junction of South Circular Road & Chapelizod bypass, Islandbridge, Dublin 8	Córas Iompair Éireann, Heuston Station, Saint John's Road West, Dublin 8, D08 E2CV	None	Owner(s)

Lands Being Temporarily Acquired

Number on	Quantity	, Description, and situation of land	Owners or Reputed Owners	Lessees or Reputed Lessees	Occupiers
map deposited at NTA					
1003(1).2a	Area (Ha):	0.10348	Dublin City Council,		
(cont'd)	Area (m2):	1034.8	Civic Offices,		
	Description:	Access Road	Wood Quay,		
	County:	Dublin	Dublin 8,		
	Address:	Roadway at junction of South Circular	D08 RF3F		
		Road & Chapelizod bypass,			
		Islandbridge, Dublin 8			
1003(2).2a	Area (Ha):	0.12057	Córas Iompair Éireann,	None	Owner(s)
	Area (m2):	1205.7	Heuston Station,		
	Description:	Access Road	Saint John's Road West,		
	County:	Dublin	Dublin 8,		
	Address:	Roadway at junction of South Circular	D08 E2CV		
		Road & St. John's Road West,			
		Islandbridge, Dublin 8			
			Dublin City Council,		
			Civic Offices,		
			Wood Quay,		
			Dublin 8,		
			D08 RF3F		

Lands Being Temporarily Acquired

Number on	Quantity	, Description, and situation of land	Owners or Reputed Owners	Lessees or Reputed Lessees	Occupiers
map					
deposited at					
NTA					
1004(2).2c	Area (Ha):	0.02167	Fox Connect Ltd.,	None	Electricity Supply Board,
	Area (m2):	216.7	1st Floor,		Two Gateway,
	Description:	Commercial	55 Percy Place,		East Wall Road,
	County:	Dublin	Dublin 4		Dublin 3,
	Address:	Fox Hunter Bar Car Park & Exit Road,			D03 A995
		Lucan, Co. Dublin			
					Elephant & Castle Limited,
					First Floor,
					55 Percy Place,
					Dublin 4
					The Foxhunter,
					Lucan Road,
					Ballydowd,
					Lucan,
					Co. Dublin,
					K78P285

Lands Being Temporarily Acquired

Number on	Quantity	, Description, and situation of land	Owners or Reputed Owners	Lessees or Reputed Lessees	Occupiers
map deposited at NTA					
1004(2).2c	Area (Ha):	0.02167			Wowburger,
(cont'd)	Area (m2):	216.7			Lucan Road,
	Description:	Commercial			Ballydowd,
	County:	Dublin			Lucan,
	Address:	Fox Hunter Bar Car Park & Exit Road,			Co. Dublin,
		Lucan, Co. Dublin			K78P285
1006(2).2f	Area (Ha): Area (m2):	0.06592 659.2	Mr. Matthew Fagan, c/o The Hermitage Golf Club,	None	Owner(s)
	Description:	Recreational	Lucan,		
	County:	Dublin	Co. Dublin,		
	Address:	Entrance to Hermitage Golf Club,	K78R2P5		
		Lucan, Co. Dublin			
			Mr. Neville Murdock, c/o The Hermitage Golf Club, Lucan, Co. Dublin,		Alrewas Investments Ltd., 5 Mitchell's Court, Kerry Pike, Cork,
			K78R2P5		T23 R2CX

Lands Being Temporarily Acquired

Number on	Quantity	, Description, and situation of land	Owners or Reputed Owners	Lessees or Reputed Lessees	Occupiers
map deposited at NTA					
1006(2).2f (cont'd)	Area (Ha): Area (m2): Description: County:	0.06592 659.2 Recreational Dublin	Ms. June O'Brien, c/o The Hermitage Golf Club, Lucan, Co. Dublin,		
	Address:	Entrance to Hermitage Golf Club, Lucan, Co. Dublin	K78R2P5		
			South Dublin County Council, County Hall, Tallaght, Dublin 24, D24A3XC		
			The Trustees of Hermitage Golf Club, c/o The Hermitage Golf Club, Lucan Road, Lucan, Co. Dublin, K78R2P5		

Lands Being Temporarily Acquired

Number on	Quantity	, Description, and situation of land	Owners or Reputed Owners	Lessees or Reputed Lessees	Occupiers
map					
deposited at					
NTA					
1007(2).2f	Area (Ha):	1.14895	Mr. Matthew Fagan,	None	Owner(s)
	Area (m2):	11489.5	c/o The Hermitage Golf Club,		
	Description:	Recreational	Lucan,		
	County:	Dublin	Co. Dublin,		
	Address:	Hermitage Golf Club, Lucan, Co.	K78R2P5		
		Dublin, K78R2P5			
			Mr. Neville Murdock,		
			c/o The Hermitage Golf Club,		
			Lucan,		
			Co. Dublin,		
			K78R2P5		
			Ma Lara O'Drian		
			Ms. June O'Brien,		
			c/o The Hermitage Golf Club,		
			Lucan,		
			Co. Dublin,		
			K78R2P5		

Lands Being Temporarily Acquired

Number on map	Quantity	, Description, and situation of land	Owners or Reputed Owners	Lessees or Reputed Lessees	Occupiers
deposited at NTA					
1007(2).2f (cont'd)	Area (Ha): Area (m2): Description: County: Address:	1.14895 11489.5 Recreational Dublin Hermitage Golf Club, Lucan, Co. Dublin, K78R2P5	South Dublin County Council, County Hall, Tallaght, Dublin 24, D24A3XC The Trustees of Hermitage Golf Club, c/o The Hermitage Golf Club, Lucan Road, Lucan,		
1008(2).2f	Area (Ha): Area (m2): Description: County: Address:	0.02535 253.5 Recreational Dublin Hermitage Park, Lucan, Co. Dublin	Co. Dublin, K78R2P5 Lark Developments Limited (Dissolved Company), c/o Minister for Public Expenditure and Reform, c/o Nelius Lynch/ Philip Byrne, Office of Public Works, Jonathan Swift Street, Trim, Co. Meath, C15 NX36	None	Owner(s)

Lands Being Temporarily Acquired

Number on	Quantity	, Description, and situation of land	Owners or Reputed Owners	Lessees or Reputed Lessees	Occupiers
map deposited at NTA					
1008(2).2f	Area (Ha):	0.02535	South Dublin County Council,		
(cont'd)	Area (m2):	253.5	County Hall,		
	Description:	Recreational	Tallaght,		
	County:	Dublin	Dublin 24,		
	Address:	Hermitage Park, Lucan, Co. Dublin	D24A3XC		
1008(3).2f	Area (Ha):	0.02689	Lark Developments Limited	None	Owner(s)
	Area (m2):	268.9	(Dissolved Company),		
	Description:	Recreational	c/o Minister for Public		
	County:	Dublin	Expenditure and Reform,		
	Address:	Hermitage Park, Lucan, Co. Dublin	c/o Nelius Lynch/ Philip Byrne,		
			Office of Public Works,		
			Jonathan Swift Street,		
			Trim,		
			Co. Meath,		
			C15 NX36		
			South Dublin County Council,		
			County Hall,		
			Tallaght,		
			Dublin 24,		
			D24A3XC		

Lands Being Temporarily Acquired

Number on	Quantity,	, Description, and situation of land	Owners or Reputed Owners	Lessees or Reputed Lessees	Occupiers
map					
deposited at					
NTA					
1009(2).2c	Area (Ha):	0.02191	South Dublin County Council,	None	Owner(s)
	Area (m2):	219.1	County Hall,		
	Description:	Commercial	Tallaght,		
	County:	Dublin	Dublin 24,		
	Address:	Sureweld, Fonthill, Lucan, Co. Dublin,	D24A3XC		
		K78 EH50			
			Sureweld International Limited,		Cellnex Ireland Limited,
			Lucan Road,		Suite 311,
			Lucan,		Q House,
			Co. Dublin,		76 Furze Road,
			K78EH50		Sandyford Business Park,
					Dublin 18,
					D18YV50
					On Tower Ireland Limited,
					Suite 311 Q House,
					76 Furze Road,
					Sandyford Industrial Estate,
					Dublin 18,
					D18 YV50

Lands Being Temporarily Acquired

Number on	Quantity	, Description, and situation of land	Owners or Reputed Owners	Lessees or Reputed Lessees	Occupiers
map deposited at NTA					
1009(2).2c (cont'd)	Area (Ha): Area (m2): Description: County: Address:	0.02191 219.1 Commercial Dublin Sureweld, Fonthill, Lucan, Co. Dublin, K78 EH50			Three Ireland (Hutchison) Limited, 28/29 Sir John Rogerson's Quay, Dublin 2, D02EY80
1010(2).2i	Area (Ha): Area (m2): Description: County: Address:	0.14007 1400.7 Community Dublin Woodland to Front of Hermitage Clinic, Lucan, Co. Dublin	Hermitage Clinic Unlimited Company, Old Lucan Road, Dublin 20, D20W722 South Dublin County Council, County Hall, Tallaght, Dublin 24, D24A3XC	None	Owner(s) Ervia, Colvill House, 24-26 Talbot Street, Dublin 1, D01NP86

Lands Being Temporarily Acquired

Number on	Quantity	, Description, and situation of land	Owners or Reputed Owners	Lessees or Reputed Lessees	Occupiers
map					
deposited at					
NTA					
1010(2).2i	Area (Ha):	0.14007	Torcross Unlimited Company,		
(cont'd)	Area (m2):	1400.7	Old Lucan Road,		
	Description:	Community	Dublin 20,		
	County:	Dublin	D20W722		
	Address:	Woodland to Front of Hermitage			
		Clinic, Lucan, Co. Dublin			
1011(2).2b	Area (Ha):	0.05376	Luttrellstown Castle Unlimited	None	The Governors of St.
	Area (m2):	537.6	Company,		Patrick's Hospital,
	Description:	Agriculture	Castleknock,		St. Edmundsbury,
	County:	Dublin	Dublin 15		Lucan,
	Address:	Land opposite Lucan Retail Park,			Co. Dublin,
		Lucan Road, Lucan, Co. Dublin			K78NW63
1014(2).2c	Area (Ha):	0.11694	Barkhill Ltd.,	Liffey Valley Office	Owner(s)
	Area (m2):	1169.4	21 Lavitt's Quay,	Campus Management	
	Description:	Commercial	Co. Cork,	Company CLG,	
	County:	Dublin	Т12НҮТ9	21 Lavitt's Quay,	
	Address:	Land adjoining Block B, Liffey Valley		Cork,	
		Office Campus & Fonthill Road,		Co. Cork,	
		Quarryvale, Co. Dublin		T12HYT9	

Lands Being Temporarily Acquired

Number on	Quantity, Description, and situation of land		Owners or Reputed Owners	Lessees or Reputed Lessees	Occupiers
map					
deposited at NTA					
1014(2).2c	Area (Ha):	0.11694	BVK Elektra 2 Liffey Phase 1		Abbott,
(cont'd)	Area (m2):	1169.4	ICAV,		Floor 3,
(cont a)	` '	Commercial	*		· · · · · · · · · · · · · · · · · · ·
	Description:		25-28 North Wall Quay,		Block B,
	County:	Dublin	Dublin 1		Liffey Valley Office
	Address:	Land adjoining Block B, Liffey Valley			Campus,
		Office Campus & Fonthill Road,			Dublin 22
		Quarryvale, Co. Dublin			
			Comhlucht na h-Eireann Um		Amo t/a Johnson &
			Arachas Cuideachta Phoibli		Johnson,
			Theoranta (New Ireland		Floor 4,
			Assurance Co. PLC),		Block B,
			5-9 Frederick Street South,		Liffey Valley Office
			Dublin 2,		Campus,
			D02 DF29		Dublin 22
			Northern Trust Fiduciary		Barkhill Ltd.,
			Services (Ireland) Ltd,		21 Lavitt's Quay,
			Northern Trust,		Co. Cork,
			Georges Court,		T12HYT9
			54-62 Townsend Street,		
			Dublin 2,		
			D02 R156		

Lands Being Temporarily Acquired

Number on	Quantity	, Description, and situation of land	Owners or Reputed Owners	Lessees or Reputed Lessees	Occupiers
map deposited at NTA					
1014(2).2c (cont'd)	Area (Ha): Area (m2): Description: County: Address:	0.11694 1169.4 Commercial Dublin Land adjoining Block B, Liffey Valley Office Campus & Fonthill Road, Quarryvale, Co. Dublin			C. J. Fallon, Floor 1, Block B, Liffey Valley Office Campus, Dublin 22 South Dublin County Council, County Hall, Tallaght, Dublin 24, D24A3XC The Occupier, Floor 1, Block B, Liffey Valley Office Campus, Dublin 22

Lands Being Temporarily Acquired

Number on map deposited at NTA	Quantity	, Description, and situation of land	Owners or Reputed Owners	Lessees or Reputed Lessees	Occupiers
1014(2).2c (cont'd)	Area (Ha): Area (m2): Description: County: Address:	0.11694 1169.4 Commercial Dublin Land adjoining Block B, Liffey Valley Office Campus & Fonthill Road, Quarryvale, Co. Dublin			Valero, Floor 2, Block B, Liffey Valley Office Campus, Dublin 22
1015(2).2c	Area (Ha): Area (m2): Description: County: Address:	0.00782 78.2 Commercial Dublin Palmerstown Lodge, 22 Kennelsfort Road Lower, Palmerstown, Dublin 20, D20 DC99	Mr. Gerald O'Connor, Palmerstown Lodge, 22 Kennelsfort Road Lower, Palmerstown, Dublin 20, D20DC99 South Dublin County Council, County Hall, Tallaght, Dublin 24, D24A3XC	Owner(s)	Owner(s)

Lands Being Temporarily Acquired

Number on		, Description, and situation of land	Owners or Reputed Owners	Lessees or Reputed Lessees	Occupiers
map					
deposited at					
NTA		T			
1015(2).2c	Area (Ha):	0.00782	Swift Accommodation Limited,		
(cont'd)	Area (m2):	78.2	Palmerstown Lodge,		
	Description:	Commercial	22 Kennelsfort Road Lower,		
	County:	Dublin	Palmerstown,		
	Address:	Palmerstown Lodge, 22 Kennelsfort	Dublin 20,		
		Road Lower, Palmerstown, Dublin 20,	D20DC99		
		D20 DC99			
1015(0) 0		0.00404		76.7	Y ()
1016(2).2c	Area (Ha):	0.00484	Mr. John Desmond Bruton,	Mr. Festus Haastrup,	Lessee(s)
	Area (m2):	48.4	Confey Stud,	20 Kennelsfort Road Lower,	
	Description:	Commercial	Leixlip,	Dublin 20,	
	County:	Dublin	Co. Kildare,	D20CX86	
	Address:	20 Kennelsfort Road Lower,	W23H5CD		
		Palmerstown, Dublin 20, D20 CX86			
			Ms. Christina Jane Bruton,	Mr. Michael O'Sullivan,	Eircom Ltd.,
			46 Cherbury Court,	20 Kennelsfort Road Lower,	Eir Network Management
			Booterstown,	Palmerstown,	Centre,
			Blackrock,	Palmerstown,	2022 Bianconi Avenue,
			Co. Dublin,	Dublin 20,	Citywest Business Campus,
			A94YK73	D20CX86	Dublin 24,
					D24HX03

Lands Being Temporarily Acquired

Number on	Quantity	, Description, and situation of land	Owners or Reputed Owners	Lessees or Reputed Lessees	Occupiers
map deposited at NTA					
1016(2).2c	Area (Ha):	0.00484	Ms. Mary Alford,	Swift Accommodation	Electricity Supply Board,
(cont'd)	Area (m2):	48.4	Confey Stud,	Limited,	Two Gateway,
	Description:	Commercial	Leixlip,	Palmerstown Lodge,	East Wall Road,
	County:	Dublin	Co. Kildare,	22 Kennelsfort Road Lower,	Dublin 3,
	Address:	20 Kennelsfort Road Lower,	W23H5CD	Palmerstown,	D03 A995
		Palmerstown, Dublin 20, D20 CX86		Dublin 20,	
				D20DC99	
			The Estate of Richard D.	The Estate of Patrick	
			Bruton,	Molloy,	
			c/o Marion Bruton,	c/o Padraig Molloy,	
			27 Park Drive,	Saint Philomena's,	
			Ranelagh,	Hazelhatch Road,	
			Dublin 6,	Celbridge,	
			D06R1H7	Co. Kildare	
1017(3).2f	Area (Ha):	0.02316	South Dublin County Council,	None	Owner(s)
	Area (m2):	231.6	County Hall,		
	Description:	Recreational	Tallaght,		
	County:	Dublin	Dublin 24,		
	Address:	Green space at junction of Kennelsfort	D24A3XC		
		Road Upper & Palmerstown Bypass,			
		Palmerstown, Dublin 20			

Lands Being Temporarily Acquired

Number on	Quantity	, Description, and situation of land	Owners or Reputed Owners	Lessees or Reputed Lessees	Occupiers
map deposited at NTA					
1017(4).2f	Area (Ha): Area (m2): Description: County: Address:	0.02561 256.1 Recreational Dublin Green space at junction of Kennelsfort Road Upper & Palmerstown Bypass, Palmerstown, Dublin 20	South Dublin County Council, County Hall, Tallaght, Dublin 24, D24A3XC	None	Owner(s)
1019(2).2c	Area (Ha): Area (m2): Description: County: Address:	0.01166 116.6 Commercial Dublin Green space at Palmerstown Service Station, Lucan Road, Dublin 20, D20 K720	Mr. Barry Lyons, Barry Lyons Solicitors, Crescent Hall, Mount Street Crescent, Dublin 2, D02YF20	Circle K Ireland Energy Limited, c/o Jonathan Preston, Circle K House, Beech Hill Office Campus, Beech Hill Road, Dublin 4, D04Y016	Applegreen, 17 Joyce Way, Park West Business Park, Dublin 12, D12F2V3
			Mr. Graham Kenny, Kenny Solicitors, 57 Fitzwilliam Square, Dublin 2, D02CP02	Petrogas Group Ltd., 17 Joyce Way, Park West Business Park, Dublin12, D12F2V3	South Dublin County Council, County Hall, Tallaght, Dublin 24, D24A3XC

Lands Being Temporarily Acquired

Number on	Quantity	, Description, and situation of land	Owners or Reputed Owners	Lessees or Reputed Lessees	Occupiers
map deposited at NTA					
1019(2).2c (cont'd)	Area (Ha): Area (m2): Description: County: Address:	0.01166 116.6 Commercial Dublin Green space at Palmerstown Service Station, Lucan Road, Dublin 20, D20 K720	South Dublin County Council, County Hall, Tallaght, Dublin 24, D24A3XC		
1020(2).2f	Area (Ha): Area (m2): Description: County: Address:	0.01594 159.4 Recreational Dublin Green verge along Palmerstown Bypass, beside Palmerstown Avenue, Palmerstown, Dublin 20	Respond, Airmount, Dominick Place, Co. Waterford, X91D780	None	Owner(s)
			South Dublin County Council, County Hall, Tallaght, Dublin 24, D24A3XC		Eircom Ltd., Eir Network Management Centre, 2022 Bianconi Avenue, Citywest Business Campus, Dublin 24, D24HX03

Lands Being Temporarily Acquired

Number on	Quantity, Description, and situation of land		Owners or Reputed Owners	Lessees or Reputed Lessees	Occupiers
map deposited at NTA					
1020(2).2f (cont'd)	Area (Ha): Area (m2): Description: County: Address:	0.01594 159.4 Recreational Dublin Green verge along Palmerstown Bypass, beside Palmerstown Avenue, Palmerstown, Dublin 20			Electricity Supply Board, Two Gateway, East Wall Road, Dublin 3, D03 A995
1021(2).2f	Area (Ha): Area (m2): Description: County: Address:	0.04815 481.5 Recreational Dublin Road embankment adjoining City of Dublin Education & Training Board, Chapelizod Bypass, Dublin 20	Dublin City Council, Civic Offices, Wood Quay, Dublin 8, D08 RF3F	None	Owner(s)
1022(2).2f	Area (Ha): Area (m2): Description: County: Address:	0.02577 257.7 Recreational Dublin Land at junction of Chapelizod Bypass & Chapelizod Hill Road, Chapelizod, Dublin 20	Dublin City Council, Civic Offices, Wood Quay, Dublin 8, D08 RF3F	None	Owner(s)

Lands Being Temporarily Acquired

Number on	Quantity, Description, and situation of land		Owners or Reputed Owners	Lessees or Reputed Lessees	Occupiers
map deposited at NTA					
1022(2).2f	Area (Ha):	0.02577	Parkvale Developments Limited		
(cont'd)	Area (m2):	257.7	(Dissolved Company),		
	Description:	Recreational	c/o The Minister for Public		
	County:	Dublin	Expenditure and Reform/Nelius		
	Address:	Land at junction of Chapelizod Bypass	Lynch/Philip Byrne,		
		& Chapelizod Hill Road, Chapelizod,	Office of Public Works,		
		Dublin 20	Jonathan Swift Street,		
			Trim. Co. Meath. C15 NX36		
1023(2).2f	Area (Ha):	0.04406	Dublin City Council,	Owner(s)	Owner(s)
	Area (m2):	440.6	Civic Offices,		
	Description:	Recreational	Wood Quay,		
	County:	Dublin	Dublin 8,		
	Address:	Knockmaree Apartments, Chapelizod	D08 RF3F		
		Hill Road, Chapelizod Bypass, Dublin			
		8			
			Knockmaree Management		
			Company CLG,		
			6 Charlemont Terrace,		
			Crofton Road,		
			Dun Laoghaire,		
			Co. Dublin,		
			A96F8W5		

Lands Being Temporarily Acquired

Number on	Quantity	, Description, and situation of land	Owners or Reputed Owners	Lessees or Reputed Lessees	Occupiers
map					
deposited at					
NTA					
1024(1).2f	Area (Ha):	0.44664	Dublin City Council,	Good Counsel Liffey Gaels	Lessee(s)
	Area (m2):	4466.4	Civic Offices,	GAA & Camogie Club,	
	Description:	Recreational	Wood Quay,	c/o The Club Secretary,	
	County:	Dublin	Dublin 8,	Davitt Road,	
	Address:	Green space at Liffey Gaels Park, Con	D08 RF3F	Goldenbridge,	
		Colbert Road, Dublin 10		Drimnagh,	
				Dublin 12	
				Mr. George O'Gorman, Liffey Gaels GAA Club, Sarsfield Road, Ballyfermot, Dublin 10, D10YY48 Mr. John Costello, Liffey Gaels GAA Club, Sarsfield Road, Ballyfermot, Dublin 10, D10YY48	

Lands Being Temporarily Acquired

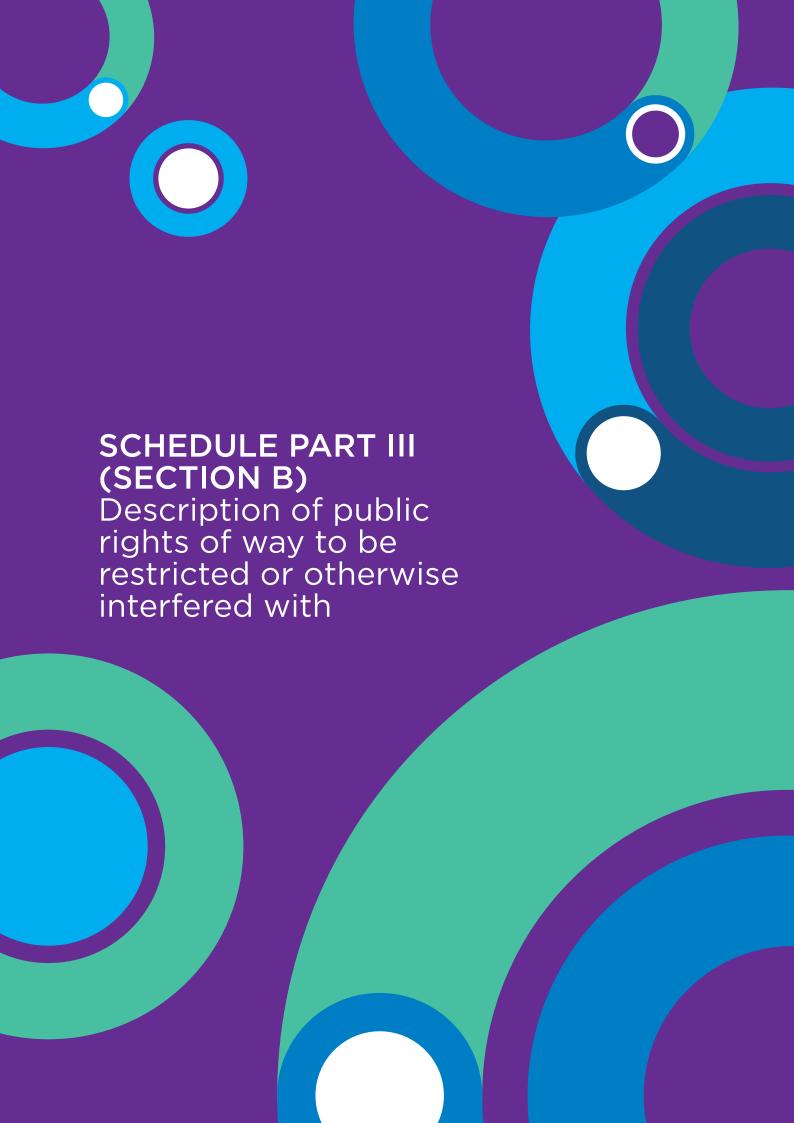
Number on	Quantity	, Description, and situation of land	Owners or Reputed Owners	Lessees or Reputed Lessees	Occupiers
map deposited at NTA					
1024(1).2f (cont'd)	Area (Ha): Area (m2): Description: County: Address:	0.44664 4466.4 Recreational Dublin Green space at Liffey Gaels Park, Con Colbert Road, Dublin 10		Mr. Joseph Vaughan, Liffey Gaels GAA Club, Sarsfield Road, Ballyfermot, Dublin 10, D10YY48 Mr. Michael Delaney, Liffey Gaels GAA Club, Sarsfield Road, Ballyfermot, Dublin 10, D10YY48 Mr. Tony Carroll, Liffey Gaels GAA Club, Sarsfield Road, Ballyfermot, Dublin 10, D10YY48	



Description of public rights of way to be extinguished

Description of public rights of way to be extinguished

Reference	Description
	NONE SUCH



Description of public rights of way to be restricted or otherwise interfered with

Description of public rights of way to be restricted or otherwise interfered with

Reference	Description
BA	All rights of traffic over that section of the public right of way on R148 Palmerstown Bypass in the County of Dublin and between the lines BA1 and BA2, shown coloured green on the Deposit Map reference 0006-DM-0009.



Reference	Description	Owners or Reputed Owners of the Right to be Acquired
CA	All private rights within the area shaded orange and labelled 'CA' on the	Health Service Executive,
	deposit map reference 0006-DM-0001 associated with plot reference	Dr. Steevens' Hospital,
	1012(1).1f as described in Part I of the Schedule.	Dublin 8
		South Dublin County Council,
		County Hall,
		Tallaght,
		Dublin 24,
		D24A3XC
		The Governors of St. Patrick's Hospital,
		St. Edmundsbury,
		Lucan,
		Co. Dublin,
		K78NW63
СВ	All private rights within the area shaded orange and labelled 'CB' on the	The Governors of St. Patrick's Hospital,
	deposit map reference 0006-DM-0001 associated with plot reference	St. Edmundsbury,
	1011(1).1b as described in Part I of the Schedule.	Lucan,
		Co. Dublin,
		K78NW63

Reference	Description	Owners or Reputed Owners of the Right to be Acquired
CC	All private rights within the area shaded orange and labelled 'CC' on the	Alrewas Investments Ltd.,
	deposit map reference 0006-DM-0002 associated with plot reference	5 Mitchell's Court,
	1005(1).1a as described in Part I of the Schedule.	Kerry Pike,
		Cork,
		T23 R2CX
		Luttrellstown Castle Unlimited Company,
		Castleknock,
		Dublin 15
		Mr. Matthew Fagan,
		c/o The Hermitage Golf Club,
		Lucan,
		Co. Dublin,
		K78R2P5
		Mr. Neville Murdock,
		c/o The Hermitage Golf Club,
		Lucan,
		Co. Dublin,
		K78R2P5

Reference	Description	Owners or Reputed Owners of the Right to be Acquired
CC	All private rights within the area shaded orange and labelled 'CC' on the	Ms. June O'Brien,
(cont'd)	deposit map reference 0006-DM-0002 associated with plot reference	c/o The Hermitage Golf Club,
	1005(1).1a as described in Part I of the Schedule.	Lucan,
		Co. Dublin,
		K78R2P5
		South Dublin County Council,
		County Hall,
		Tallaght,
		Dublin 24,
		D24A3XC
		The Trustees of Hermitage Golf Club,
		c/o The Hermitage Golf Club,
		Lucan Road,
		Lucan,
		Co. Dublin,
		K78R2P5
CD	All private rights within the area shaded orange and labelled 'CD' on the	Electricity Supply Board,
	deposit map reference 0006-DM-0002 associated with plot reference	Two Gateway,
	1004(1).1c as described in Part I of the Schedule.	East Wall Road,
		Dublin 3,
		D03 A995

Reference	Description	Owners or Reputed Owners of the Right to be Acquired
CE	All private rights within the area shaded orange and labelled 'CE' on the	Alrewas Investments Ltd.,
	deposit map reference 0006-DM-0002 associated with plot reference	5 Mitchell's Court,
	1006(1).1f as described in Part I of the Schedule.	Kerry Pike,
		Cork,
		T23 R2CX
		Mr. Matthew Fagan,
		c/o The Hermitage Golf Club,
		Lucan,
		Co. Dublin,
		K78R2P5
		Mr. Neville Murdock,
		c/o The Hermitage Golf Club,
		Lucan,
		Co. Dublin,
		K78R2P5
		Ms. June O'Brien,
		c/o The Hermitage Golf Club,
		Lucan,
		Co. Dublin,
		K78R2P5

SCHEDULE PART IV (SECTION A)

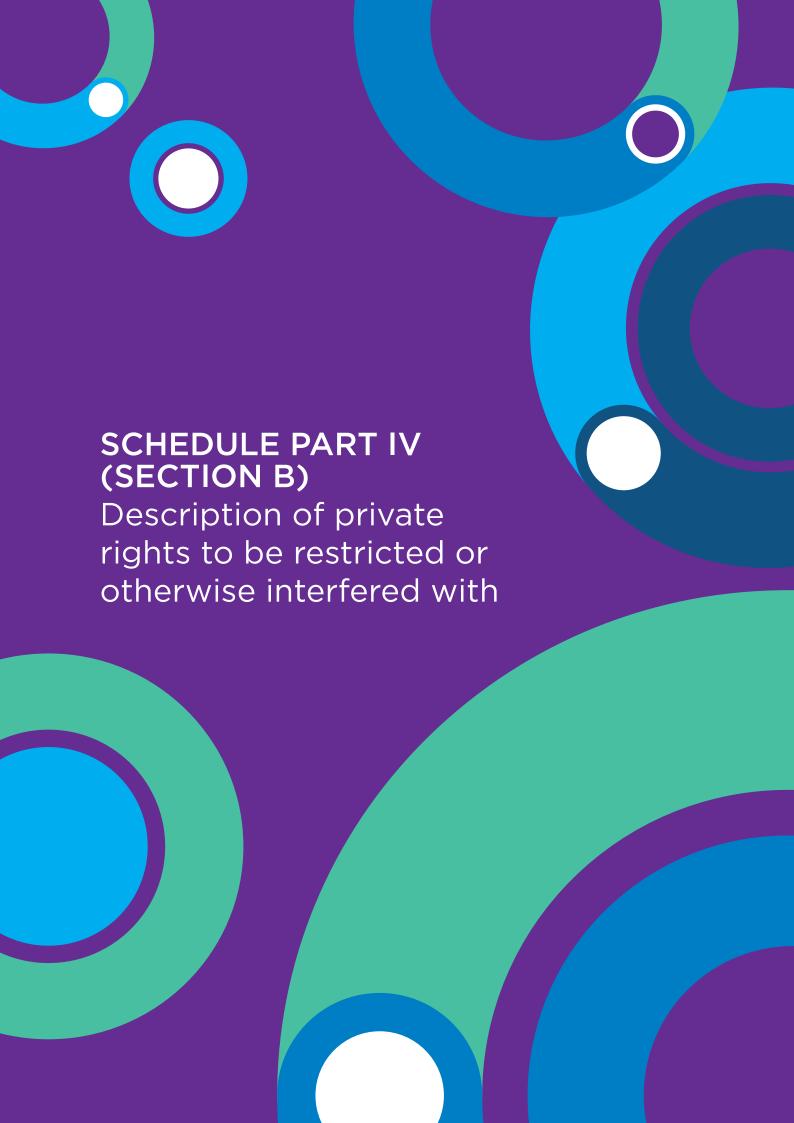
Description of private rights to be acquired

Reference	Description	Owners or Reputed Owners of the Right to be Acquired
CE	All private rights within the area shaded orange and labelled 'CE' on the	South Dublin County Council,
(cont'd)	deposit map reference 0006-DM-0002 associated with plot reference	County Hall,
	1006(1).1f as described in Part I of the Schedule.	Tallaght,
		Dublin 24,
		D24A3XC
		The Trustees of Hermitage Golf Club,
		c/o The Hermitage Golf Club,
		Lucan Road,
		Lucan,
		Co. Dublin,
		K78R2P5
CF	All private rights within the area shaded orange and labelled 'CF' on the	Ervia,
	deposit map reference 0006-DM-0005 associated with plot reference	Colvill House,
	1010(1).1i as described in Part I of the Schedule.	24-26 Talbot Street,
		Dublin 1,
		D01NP86
CG	All private rights within the area shaded orange and labelled 'CG' on the	Ervia,
	deposit map reference 0006-DM-0006 associated with plot reference	Colvill House,
	1013(1).1f as described in Part I of the Schedule.	24-26 Talbot Street,
		Dublin 1,
		D01NP86

SCHEDULE PART IV (SECTION A)

Description of private rights to be acquired

Reference	Description	Owners or Reputed Owners of the Right to be Acquired
СН	All private rights within the area shaded orange and labelled 'CH' on the	Eircom Ltd.,
	deposit map reference 0006-DM-0008 associated with plot reference	Eir Network Management Centre,
	1016(1).1c as described in Part I of the Schedule.	2022 Bianconi Avenue,
		Citywest Business Campus,
		Dublin 24,
		D24HX03
		Electricity Supply Board,
		Two Gateway,
		East Wall Road,
		Dublin 3,
		D03 A995
CI	All private rights within the area shaded orange and labelled 'CI' on the	Eircom Ltd.,
	deposit map reference 0006-DM-0013 associated with plot reference	Eir Network Management Centre,
	1001(1).1i as described in Part I of the Schedule.	2022 Bianconi Avenue,
		Citywest Business Campus,
		Dublin 24,
		D24HX03
		Electricity Supply Board,
		Two Gateway,
		East Wall Road,
		Dublin 3,
		D03 A995



SCHEDULE PART IV (SECTION B)

SCHEDULE PART IV (SECTION B)

Reference	Description	Owners or Reputed Owners of the Right to be Restricted or Otherwise Interfered With
	NONE SUCH	



SCHEDULE

PART IV (SECTION C)

SCHEDULE PART IV (SECTION C)

Reference	Description	Owners or Reputed Owners of the Right to be Temporarily Restricted or Otherwise Interfered With
EA	All private rights within the area shaded blue and labelled 'EA' on the	The Governors of St. Patrick's Hospital,
	deposit map reference 0006-DM-0001 associated with plot reference	St. Edmundsbury,
	1011(2).2b as described in Part II of the Schedule.	Lucan,
		Co. Dublin,
		K78NW63
EB	All private rights within the area shaded blue and labelled 'EB' on the	Electricity Supply Board,
	deposit map reference 0006-DM-0002 associated with plot reference	Two Gateway,
	1004(2).2c as described in Part II of the Schedule.	East Wall Road,
		Dublin 3,
		D03 A995
EC	All private rights within the area shaded blue and labelled 'EC' on the	Alrewas Investments Ltd.,
	deposit map reference 0006-DM-0002 associated with plot reference	5 Mitchell's Court,
	1006(2).2f as described in Part II of the Schedule.	Kerry Pike,
		Cork,
		T23 R2CX
		Mr. Matthew Fagan,
		c/o The Hermitage Golf Club,
		Lucan,
		Co. Dublin,
		K78R2P5

SCHEDULE PART IV (SECTION C)

Reference	Description	Owners or Reputed Owners of the Right to be Temporarily
		Restricted or Otherwise Interfered With
EC	All private rights within the area shaded blue and labelled 'EC' on the	Mr. Neville Murdock,
(cont'd)	deposit map reference 0006-DM-0002 associated with plot reference	c/o The Hermitage Golf Club,
	1006(2).2f as described in Part II of the Schedule.	Lucan,
		Co. Dublin,
		K78R2P5
		Ms. June O'Brien,
		c/o The Hermitage Golf Club,
		Lucan,
		Co. Dublin,
		K78R2P5
		South Dublin County Council,
		County Hall,
		Tallaght,
		Dublin 24,
		D24A3XC
		The Trustees of Hermitage Golf Club,
		c/o The Hermitage Golf Club,
		Lucan Road,
		Lucan,
		Co. Dublin,
		K78R2P5

SCHEDULE PART IV (SECTION C)

Reference	Description	Owners or Reputed Owners of the Right to be Temporarily
		Restricted or Otherwise Interfered With
ED	All private rights within the area shaded blue and labelled 'ED' on the	Ervia,
	deposit map reference 0006-DM-0005 associated with plot reference	Colvill House,
	1010(2).2i as described in Part II of the Schedule.	24-26 Talbot Street,
		Dublin 1,
		D01NP86
EE	All private rights within the area shaded blue and labelled 'EE' on the	Barkhill Ltd.,
	deposit map reference 0006-DM-0007 associated with plot reference	21 Lavitt's Quay,
	1014(2).2c as described in Part II of the Schedule.	Co. Cork,
		T12HYT9
EF	All private rights within the area shaded blue and labelled 'EF' on the	Eircom Ltd.,
	deposit map reference 0006-DM-0008 associated with plot reference	Eir Network Management Centre,
	1016(2).2c as described in Part II of the Schedule.	2022 Bianconi Avenue,
		Citywest Business Campus,
		Dublin 24,
		D24HX03
		Electricity Supply Board,
		Two Gateway,
		East Wall Road,
		Dublin 3,
		D03 A995

SCHEDULE PART IV (SECTION C)

Reference	Description	Owners or Reputed Owners of the Right to be Temporarily
		Restricted or Otherwise Interfered With
EG	All private rights within the area shaded blue and labelled 'EG' on the	Eircom Ltd.,
	deposit map reference 0006-DM-0013 associated with plot reference	Eir Network Management Centre,
	1001(2).2i as described in Part II of the Schedule.	2022 Bianconi Avenue,
		Citywest Business Campus,
		Dublin 24,
		D24HX03
		Electricity Supply Board,
		Two Gateway,
		East Wall Road,
		Dublin 3,
		D03 A995



The official seal of the NTA was affixed hereto

This 25 th day of October, 2022 in presence of:

STORY OF STO

Member of the Authority



National Transport Authority Dún Scéine Harcourt Lane Dublin 2 D02 WT20



